VILLAGE OF BARRINGTON HILLS

Zoning Board of AppealsNOTICE OF MEETING



Monday, May 18, 2015 ~ 7:30 pm MacArthur Room - 112 Algonquin Road

AGENDA

- 1. Organizational
 - 1.1 Call to Order
 - 1.2 Roll Call
- 2. [Vote] Minutes
- 3. PUBLIC HEARING
 - 3.1 789 Plum Tree Road Special Use Artificial Lake
 - 3.2 420 County Line Special Use Amendment Signage Entry Way

PUBLIC MEETING

- 4. [Vote] 789 Plum Tree Road Special Use Artificial Lake
- 5. [Vote] 420 County Line Special Use Amendment Signage Entry Way
- 6. Public Comments
- 7. Adjournment

Chairman: Judith K. Freeman

PROCEDURES

Abbreviated for Posting

- 1. Petitioner or spokesperson will outline requested relief.
- 2. Witness or Experts in support of request.
- Questions from members.
- 4. Questions/Comments from the public as follows:
 - a. If you wish to make a comment during a discussion period, please raise your hand so the Chairman can recognize you.
 - For purposes of the official record of the meeting, please identify yourself before making your comment.
 - c. Please restrict yourself to one question or comment at a time and limit your remarks to three minutes in order to give others a fair opportunity to be heard.

VILLAGE OF BARRINGTON HILLS ZONING BOARD OF APPEALS MacArthur Room – Village Hall Monday, December 16, 2015

1. Organizational

Call to Order/Roll Call: The Meeting was called to Order at 7:32 p.m. by Chairman Judith Freeman. On roll call, the following members were present:

Judith Freeman, Chairman Clark Benkendorf Karen Rosene Daniel Wolfgram David Stieper

Absent: Richard Chambers

Staff Present: Robert Kosin, Village Administrator

Mary E. Dickson, Legal Counsel

2. Minutes

2.1 October 20, 2014

Member Anderson moved, seconded by Member Stieper to approve the minutes of October 20, 2014 as presented.

Roll Call: Chairman Freeman, Members Rosene, Anderson, Benkendorf, Stieper and Wolfgram voting "aye," one member absent. The Motion Carries.

2.2 November 17, 2014

Member Stieper moved, seconded by Member Anderson to approve the minutes of November 17, 2014.

Discussion: the minutes should be amended to show Member Anderson present, and to correct the name of the architect from "Melody" to "Melanie."

Roll Call: Chairman Freeman, Members Rosene, Anderson, Benkendorf, Stieper and Wolfgram voting "aye," one member absent. The Motion Carries.

2.3 December 2, 2014

Member Stieper moved, seconded by Member Anderson to approve the minutes of December 2, 2014.

Discussion: the minutes should be amended to show Member Anderson present, and to change the date to Wednesday.

Roll Call: Chairman Freeman, Members Rosene, Anderson, Benkendorf, Stieper and Wolfgram voting "aye," with one member absent. The Motion Carries.

2.4 December 3, 2014

Member Stieper moved, seconded by Member Anderson to approve the minutes of December 3, 2014.

Discussion: the minutes should be amended to show Member Anderson present.

Roll Call: Chairman Freeman, Members Rosene, Anderson, Benkendorf, Stieper, and Wolfgram voting "aye," with one member absent. The Motion Carries.

3. Public Comment:

Chairman Freeman announced her intent to move public comment to before the planned public hearings to invite public comment from any member of the public wishing to address the Zoning Board of Appeals. One resident provided comment.

PUBLIC HEARING

4. Official Zoning Map 2015 Edition

Chairman Freeman opened the public hearing on the 2015 Zoning Map at 7:40 p.m. Administrator Kosin presented information relative to its posting, and the purposes for its presentation before the Board. Greg Newton, a representative of Village engineer, Gewalt Hamilton, informed the Board that the changes to the Zoning Map were minor, reflecting the new year and changes in nomenclature for roads.

Member Stieper commented that the map did not reflect the changes to zoning resulting from approval of the horse boarding text amendment, which, he stated effectively changed the residential zoning reflected on the map to mixed use zoning. Discussion ensued as to whether there should be some symbols on the map, and concern was noted that the color green used on the map was not definitive enough to show borders of different uses.

Chairman Freeman closed the public hearing.

Member Benkendorf moved, seconded by Member Anderson to approve the 2015 Zoning Map. Discussion ensued relative to whether the map needs to reference any change resulting from adoption of the horse boarding text amendment. Roll call: Chairman Freeman, Members Anderson, Benkendorf, Rosene, Wolfgram voting "aye." Member Stieper voting "nay." The Motion Carried.

5. Amendment to Special Use Permit – 350 Bateman Road

Chairman Freeman opened the public hearing.

John Rosene addressed the Board, providing background on the existing special use permit, and the reasons for seeking an amendment to the existing permit at this time. He also presented the findings of fact required to support a special use permit.

Dialogue ensued between the Board and the petitioner, specifically regarding the reasons for: (1) making an application for permit now, when the current permit does not expire until December 2015, (2) whether the Board should put any limit on the number of

tickets which can be sold, (3) whether the Village can restrict or allow use of private roads, and (4) whether the Village should, or is, insured for the use of the property through special use for the Kalaway Cup.

Members of the public spoke in favor of the grant of the amendment.

The public hearing was closed.

Member Anderson moved, seconded by Member Benkendorf to approve finding of facts as follows:

Standards for Special Use Permit:

1) That the establishment, maintenance, or operation of the special use will not detrimental to endanger the public health, safety, morals, comfort or general welfare.

Public events have taken place on the polo field at 350 Bateman Road since 1996. The Kalaway Cup has taken place once a year since 2005. Until 2008, the entire length of Deepwood Court) and then on Deepwood Road (from Bateman Road to where Deepwood Road connects with Deepwood Court) and then on Deepwood Court to the westernmost easement into the polo field was used for polo traffic on a weekly basis during the polo season without problems or comments. Petitioner is seeking use of these roads for only one day a year. The adjacent neighbors are the Meisters, Drurys, McLaughlins, Yetarians and Robinsons, all of whom are equestrians and use these roads for equestrian purposes.

2) That the special use permit will not be injurious to the use and enjoyment of other property in the immediate vicinity for the purposes already permitted, nor substantially diminish property or impair property values within the neighborhood.

Equestrian uses are permitted uses on every adjoining property of the polo field. Public events have taken place on the polo field almost every year since 1996. The BHPC has hosted Kalaway Cup for 10 years without complaints.

3) That the establishment of the special use will not impede the normal and orderly development and improvement of surrounding property for uses permitted in the district.

Development in the vicinity of the polo field is limited to minimum 5-acre zoning. 100 percent of the properties immediately adjacent to the polo field are 5-acre properties or larger (Google Earth photo provided), all of which have facilities for equestrian purposes. The polo field is used solely for equestrian purposes. The public event is, in fact, a celebration of the equestrian lifestyle and character of Barrington Hills. Accordingly, the special use would have no effect on the normal and orderly development and improvement of surrounding properties for uses permitted in the district.

4) That adequate utilities, access roads, drainage and/or other facilities have been or are being provided.

Adequate utilities, access roads, drainage and other necessary facilities are either already in place or provided. BHPC polo activities at the 350 Bateman Road polo field are temporary in nature, from June 1 thru September 15 each year. The public event is also temporary, being one day only. Other than a scoreboard and an announcer stand, both erected by BHPC's predecessor club who operated the field between 1999 and 2003, there are no permanent fixtures added to the field. No permanent electrical service or drainage is required. Access roads are in place. Sufficient portable toilets are provided for the public event and removed as soon as possible following the event. Traffic is controlled with the help of off-duty police hired for the event. Clean-up crews police the area the evening of the event and the following day. The use of the roads requested by petitioner would have no effect on utilities, access roads, drainage and/or other facilities.

5) That adequate measures have been or will be taken to provide ingress and egress so designed as to minimize traffic congestion in the public streets and roads.

Two easements on Deepwood Road and Deepwood Court allow the owners of 350 Bateman Road and their tenants and guests to access the polo field. The BHPC has consistently taken measures to minimize traffic congestion in the public streets and roads. Police records and lack of complaints demonstrate that impact on local residents is minimal. However, BHPC continues to be willing to engage off-duty police officers to address traffic concerns.

6) That the special use shall in all other respects conform to the applicable regulations of the district in which it is located, except as such regulations may in each instance be modified by the board of trustees pursuant to the recommendations of the zoning board of appeals.

The BHPC already has a special use permit to use the polo field. As part of that special use, the BHPC has been allowed to hold a public event on the field each year. Said use(s) are clearly contemplated as permitted by Village Zoning Ordinance. The BHPC intends to comply with all village regulations.

Member Stieper moved to table until expiration of first five year special year permit to October or November. Chairman Freeman suggested that the motion is more appropriately a motion to postpone until that date. Member Stieper agreed to move to postpone until the expiration of the existing special use to October 2015, seconded by Member Wolfgram. Discussion ensued. Member Anderson argued against postponing the vote, based on the petitioner's comment regarding multi-year sponsorship opportunities, and if the Board voted it down, the petitioner could not apply for another year. Roll Call: Chairman Freeman, Members Anderson, Benkendorf and Rosene voting "nay," Members Stieper and Wolfgram voting "aye." The Motion Failed.

Roll Call on the Main Motion: Chairman Freeman, Members Anderson, Benkendorf, Rosene, Stieper and Wolfgram voting "aye," one absent. The Motion Carries.

Member Anderson moved to approve the application, subject to the following conditions, seconded by Member Benkendorf:

- 10. The Polo Club may hold one Public Event per year, subject to the following:
 - i. Sanitary facilities shall be located at the four corners of the Polo Field and shall be delivered no sooner than two (2) days prior to the Public Event and shall be removed not later than three (3) days following the Public Event.
 - ii. Attendees must vacate the event premises no later than 7:30 p.m.
- iii. Live music must cease no later than 6:00 p.m.
- iv. No more than 2,000 adult tickets may be printed and sold for the Public Event.
- v. During the Public Event, the Polo Club shall keep records of attendance and a summary of incidents related to the activities of the Polo Club.
- vi. Sound amplification and air horns must be kept to a minimum in order to limit the negative impact on surrounding properties.
- vii. The Polo Club shall engage traffic control personnel and devices for the Public Event to ensure that no parking shall be permitted on Deepwood Road and Deepwood Court.
- viii. The Special Use Permit for the Public Event only shall expire on December 31, 2035.
- ix. The Polo Club shall provide an acceptable Insurance Certificate to the Village, from an acceptable carrier, naming the Village of Barrington Hills as an additional insured, on a non-primary and non-contributing basis.

Roll Call: Chairman Freeman, Members Anderson and Benkendorf voting "aye," Members Stieper and Wolfgram voting "nay." The Motion Failed (four aye votes required for positive recommendation).

Public Meeting

6. Adjournment

Motion to adjourn by Member Stieper, seconded by Member Anderson. On a voice vote, all members voting "aye." The meeting stands adjourned at 9:25 p.m.

Approved:	 	 	
Dated:			

789 Plum Tree Road - Special Use Artificial Lake

President
MARTIN J. McLAUGHLIN

Trustees
FRITZ GOHL, Pro-Tem
JOSEPH S. MESSER
KAREN S. SELMAN
PATTY MERONI
COLLEEN KONICEK
MICHAEL HARRINGTON

DOLORES G. TRANDEL, Village Clerk



112 ALGONQUIN ROAD BARRINGTON HILLS, ILLINOIS 60010-5199 www.barringtonhills-il.gov TELEPHONE (847) 551-3000

FACSIMILE (847) 551-3050

POSTED NOTICE- ZONING BOARD OF APPEALS

The Zoning Board of Appeals, in acting upon variations, special uses, amendments of the zoning ordinance, or appeals from action taken by the Zoning Enforcement Officer, hears all such cases at a public hearing at which neighboring property owners have a right to be heard.

If the subject to the hearing, as stated below, is of concern to you, you will have an opportunity to fully express your opinions whether for or against. For your guidance, a copy of the Zoning Ordinance is available in the Village Hall.

If it is inconvenient for you to appear at the hearing, you may file your opinion by letter, giving the street and lot number of the property owned by you and for what it is now used. Please state fully what your position is regarding the subject.

You are, by this posting, notified that the subject stated below will be heard at a public hearing at the Village Hall of Barrington Hills. 112 Algonquin Road, Barrington Hills, Illinois 60010-5199.

Date and Time of Hearing: Monday, May 18, 2015 at 7:30 p.m.

Applicant: Jasper B. and Marian Sanfilipo

Address: 789 Plum Tree Road, Barrington Hills, IL

Subject: An application for a Special Use for the construction, use and maintenance of

an artificial lake

Judith K. Freeman, Chairman Zoning Board of Appeals Village of Barrington Hills Publication Date: May 1, 2015

CERTIFICATE OF PUBLICATION

Paddock Publications, Inc.

Daily Herald

Corporation organized and existing under and by virtue of the laws of the State of Illinois, DOES HEREBY CERTIFY that it is the publisher

of the DAILY HERALD. That said DAILY HERALD is a secular newspaper and has been circulated daily in the Village(s) of Algonquin, Antioch, Arlington Heights, Aurora, Barrington, Barrington Hills, Lake Barrington, North Barrington, South Barrington, Bartlett, Batavia, Buffalo Grove, Burlington, Campton Hills, Carpentersville, Cary, Deer Park, Des Plaines, South Elgin, East Dundee, Elburn, Elgin, Elk Grove Village, Fox Lake, Fox River Grove, Geneva, Gilberts, Grayslake, Green Oaks, Gurnee, Hainesville, Hampshire, Hanover Park, Hawthorn Woods, Hoffman Estates, Huntley, Inverness, Island Lake, Kildeer, Lake Villa, Lake in the Hills, Lake Zurich, Libertyville, Lincolnshire, Lindenhurst, Long Grove, Mt. Prospect, Mundelein, Palatine, Prospect Heights, Rolling Meadows, Round Lake,

Round Lake Beach, Round Lake Heights, Round Lake park, Schaumburg, Sleepy Hollow, St. Charles, Streamwood, Tower Lakes, Vernon Hills, Volo, Wauconda, Wheeling, West Dundee, Wildwood, Sugar Grove,

North Aurora

PUBLIC HEARING Before the

Zoning Board of Appeals, Village of Barrington Hills, Re: 789 Plum Tree Road Notice is hereby given that a Public Hearing will be held on Monday May 18, 2015 at 7:30 p.m. or as soon thereafter as the matter may be heard by the Zoning Board of Appeals of the Village of Barrington Hills ("Village") in the MacArthur Room of the Village Hall, 112 Algonquin Road, concerning the application for a special use for the construction, use and maintenance of an artificial lake on parcels ("Subject Property") owned by Jasper B. Sanfilipo and Marian Sanfilipo, his wife, residing at 789 Plum Tree Road, subiect to the provisions of Section 5-10-7 of the Zoning Ordinance.

The location of the Subject Property is fully described on the plat of survey to be found on file in the office of the Village Clerk and con-taining thereon a legal description of the parcels to be found on the south side of Plum Tree Road, west of Ridge Road in Section 29, Township 43 North, Range 9 East of the 3rd PM, and commonly described as 789 Plum Tree Road being in the Algonauin Township, McHenry County area of the Village.

A copy of the application for the Special Use is available for examination at the office of the Village Clerk at Barrington Hills Village Hall during the customary hours of operation. All interested parties are invited to attend the Public Hearing and will be given an opportunity to be heard.

Judith K. Freeman, Chairman Zoning Board of Appeals Village of Barrington Hills Published in Daily Herald May 1, 2015 (4406108)

County(ies) of Cook, Kane, Lake, McHenry

and State of Illinois, continuously for more than one year prior to the date of the first publication of the notice hereinafter referred to and is of general circulation throughout said Village(s), County(ies) and State.

I further certify that the DAILY HERALD is a newspaper as defined in "an Act to revise the law in relation to notices" as amended in 1992 Illinois Compiled Statutes, Chapter 7150, Act 5, Section 1 and 5. That a notice of which the annexed printed slip is a true copy, was published May 1, 2015 in said DAILY HERALD.

IN WITNESS WHEREOF, the undersigned, the said PADDOCK PUBLICATIONS, Inc., has caused this certificate to be signed by, this authorized agent, at Arlington Heights, Illinois.

PADDOCK PUBLICATIONS, INC. DAILY HERALD NEWSPAPERS

Control # 4406108

VBH ZONING ORDINANCE

5-10-7: SPECIAL USES:

- (A) Purpose: The development and execution of a zoning ordinance is based upon the division of the Village into districts, within which districts the use of land and buildings and the bulk and location of buildings and structures in relation to the land are substantially uniform. It is recognized, however, that there are special uses which, because of their unique characteristics, cannot be properly classified in any particular district or districts without consideration, in each case, of the impact of those uses upon neighboring land and of the public or private need for the particular use at the particular location. Such special uses fall into two (2) categories:
- 1. Uses publicly operated or traditionally affected with a public interest.
- 2. Uses entirely private in character but of such an unusual nature that their operation may give rise to unique problems with respect to their impact upon neighboring property or public facilities.
- (B) Initiation of Special Use: An application for a special use may be made by the owner of the subject property, or by another person having an interest therein with the written concurrence of the owner thereof, to use said property for one or more of the special uses provided for in this Zoning Title in the zoning district in which the land is situated.
- (C) Application for Special Use: An application for a special use shall be filed in writing with the Enforcing Officer. The application shall contain such information as the Zoning Board of Appeals may from time to time, by rule, require. Notice of the time and place of such public hearing shall be published at least once, not less than fifteen (15) days nor more than thirty (30) days before the hearing in a newspaper of general circulation in the Village. The published notice may be supplemented by such additional form of notice as the Board, by rule, may require.
- (D) Authorization: For each application for a special use the Zoning Board of Appeals shall report to the Board of Trustees of the Village its findings and recommendations, including the stipulations of additional conditions and guarantees that such conditions will be complied with when they are deemed necessary for the protection of the public interest.

The Board of Trustees may grant or deny any application for a special use; provided, however, that in the event of written protest against any proposed special use, signed and acknowledged by the owners of twenty percent (20%) of the property adjacent to the property proposed for a special use, and filed with the Village Clerk, such special use shall not be granted except by the favorable vote of two-thirds (2/3) of all the members of the Board of Trustees.

- (E) Standards: No special use shall be recommended by the Zoning Board of Appeals unless said Board shall find:
- 1. That the establishment, maintenance or operation of the special use will not be detrimental to or endanger the public health, safety, morals, comfort or general welfare.

VBH ZONING ORDINANCE

[(E) Standards: con't]

- 2. That the special use will not be injurious to the use and enjoyment of other property in the immediate vicinity for the purposes already permitted, nor substantially diminish and impair property values within the neighborhood.
- 3. That the establishment of the special use will not impede the normal and orderly development and improvement of surrounding property for uses permitted in the district.
- 4. That adequate utilities, access roads, drainage and/or other necessary facilities have been or are being provided.
- 5. That adequate measures have been or will be taken to provide ingress and egress so designed as to minimize traffic congestion in the public streets and roads.
- 6. That the special use shall in all other respects conform to the applicable regulations of the district in which it is located, except as such regulations may in each instance be modified by the board of trustees pursuant to the recommendation of the zoning board of appeals.
- (F) Conditions And Guaranties: Prior to the granting of any special use, the zoning board of appeals may recommend, and the board of trustees shall stipulate, such conditions and restrictions upon the establishment, location, construction, maintenance and operation of the special use as deemed necessary for the protection of the public interest and to secure compliance with the standards and requirements specified in subsection (E) of this section. In all cases in which special uses are granted, the board of trustees shall require such evidence and guaranties as it may deem necessary as proof that the conditions stipulated in connection therewith are being, and will be, complied with.

APPLICATION FOR A SPECIAL USE PERMIT

FOR THE PROPERTY LOCATED AT:

789 Plum Tree Road Barrington Hills, Illinois 60010

OWNERS:

Jasper and Marian Sanfilippo

PROPERTY INDEX NUMBERS: 20-29-127-002

20-29-127-003

20-29-176-002

20-29-176-005

20-29-126-014

20-29-126-015

20-29-126-016

20-29-126-017

20-29-126-018

ZONING BOARD OF APPEALS HEARING DATE: May 18, 2015

INDEX

Pages 3-6 Application and Supporting Evidence

Page 4 Legal Description

Page 6 Signature

Exhibit A Copy of Letter to Adjacent Property Owners

Exhibit B List of adjacent Property Owners and PIN Numbers

Exhibit C Special Use Exhibit – Drawing of Lake and Proposed Modifications

Exhibit D Authorization Letter for Heitman Architects

To: Zoning Board of Appeals Commissioners: Ms. Judith K. Freeman Chair

Mr. Clark Benkendorf Mr. Kurt Anderson Ms. Karen Rosene Mr. David Stieper Mr. Richard Chambers Mr. Daniel Wolfgram

Date: May 7, 2015

Subject: Request for Special Use Permit for the construction use and maintenance of

artificial lake.

Pertinent Information:

Owners: Fam 1999 Gst Tr Sanfilippo

789 Plum Tree Rd. Barrington, IL 60010

Mailing Address:1950 Pratt Blvd. Elk Grove Village, IL 60007

Names, Addresses and PIN Numbers of all Owners of Contiguous and Adjoining Properties:

Carol Tucker PIN No: 20-20-376-005

1 Surrey Ln.

Barrington Hills, IL 60010

David & Christine Tilles PIN No: 20-20-376-003

806 Plum Tree Rd.

Barrington Hills, IL 60010

Envall Liv Tr PIN No: 20-20-377-005

17 Surrey Ln.

Barrington Hills, IL 60010

Fam 1999 Gst Tr Sanfilippo PIN No: 20-29-176-002

789 Plum Tree Rd. Barrington, IL 60010

Mailing Address:1950 Pratt Blvd.

Elk Grove Village, IL 60007

Hill 'N Dale Farm Inc. PIN No: 20-29-176-003

65 Spring Creek Rd. Barrington, IL 60010

James Sanfilippo PIN No: 20-29-126-021

799 Plum Tree Rd.

Barrington, IL 60010-8809

Jasper & Laura Sanfilippo

777 Plum Tree Rd.

Barrington Hills, IL 60010

20-29-200-001

20-20-377-006

20-29-200-012

PIN No:

PIN No:

PIN No:

Leo & Ida Jnt Tnt Cardelli

780 Plum Tree Rd.

Barrington Hills, IL 60010 Mailing Address: PO Box 1745

Barrington, IL 60010

Matthew & Melissa Marquis

308 Ridge Rd.

Barrington Hills, IL 60010

Robert & Donna Plichta PIN No: 20-20-451-002

750 Plum Tree Rd.

Barrington Hills, IL 60010

Thomas & Elizabeth Doheny PIN No: 20-20-376-004

800 Plum Tree Rd.

Barrington Hills, IL 60010

Legal Description of Property:

PARCEL 1:

LOTS 1 - 8, INCLUSIVE, AND LOTS 12-16, INCLUSIVE, IN PLUM TREE FARMS UNIT NUMBER 4, BEING A SUBDIVISION OF THE WEST 1/2

OF THE NORTHWEST 1/4 OF SECTION 29, TOWNSHIP 43 NORTH, RANGE 9, EAST OF THE THIRD PRINCIPAL MERIDIAN, IN MCHENRY COUNTY,

ILLINOIS. (SAID PARCEL CONTAINS 689, 688 SQ. FT. = 15.833 ACRES.)

PARCEL 2:

ALL THAT PART OF LOT 14 IN ROCK RIDGE FARM SOUTH, BEING A SUBDIVISION OF PART OF SECTIONS 20, 29 AND 30, TOWNSHIP 43

TOWNSHIP 43 NORTH, RANGE 9 EAST OF THE THIRD PRINCIPAL MERIDIAN LYING EAST OF THE WEST LINES OF LOTS 1-8, INCLUSIVE IN

SAID PLUM TREE HILLS UNIT 4 EXTENDED SOUTH FROM THE NORTH LINE OF LOT 14 IN SAID ROCK RIDGE FARM SOUTH TO THE SOUTH

LINE OF LOT 14, IN SAID ROCK RIDGE FARM SOUTH, IN MCHENRY COUNTY, ILLINOIS. (SAID PARCEL CONTAINS 173, 682.91 SQ. FT.= 3.987 ACRES).

PARCEL 3:

LEGAL DESCRIPTION AS INTENDED - THIS IS ASSUMED BY ACCURATE SURVEY SERVICE TO BE WHAT THE LEGAL DESCRIPTION SHOULD BE:
ALL THAT PART OF THE EAST HALF OF THE SOUTHEAST QUARTER OF THE NORTHWEST QUARTER (EXCEPT THE EAST 142.00 FEET THEREOF)
OF SECTION 29, TOWNSHIP 43 NORTH, RANGE 9, EAST OF THE THIRD PRINCIPAL MERIDIAN, LYING NORTH OF THE CENTERLINE OF SPRING CREEK

IN McHENRY COUNTY, ILLINOIS. (SAID PARCEL CONTAINS 140, 837 SQ. FT. = 3.239 ACRES, MORE OR LESS).

LEGAL DESCRIPTION PER DEED - THIS LEGAL DESCRIPTION DOES NOT FOLLOW THE CENTERLINE OF THE CREEK - NOR DOES THE METES & BOUNDS

DESCRIPTION CLOSE. THE SOUTH BOUDARY OF THIS DESCRIPTION IS SOUTH OF THE ABOVE ASSUMED DESCRIPTION.

COMMENCING AT THE NORTHEAST CORNER OF THE SOUTHEAST 1/4 OF THE NORTHWEST 1/4; THENCE WEST ALONG THE NORTH LINE OF THE

SOUTHEAST 1/4 OF THE NORTHWEST 1/4, 142.00 FEET TO THE POINT OF BEGINNING; THENCE SOUTH ON A LINE 142.00 FEET WEST OF AND

PARALLEL WITH THE EAST LINE OF THE SOUTHEAST 1/4 OF THE NORTHWEST 1/4, 349.8 FEET TO THE CENTERLINE OF SPRING CREEK; THENCE

SOUTH 70 DEGREES 11 MINUTES WEST. 77.7 FEET; THENCE NORTH 82 DEGREES 49 MINUTES WEST, 54.0 FEET; THENCE NORTH 46 DEGREES

49 MINUTES WEST, 64.7 FEET; THENCE NORTH 72 DEGREES 04 MINUTES WEST, 262.7 FEET; THENCE SOUTH 75 DEGREES 26 MINUTES, 103.4

FEET; THENCE NORTH 1 DEGREE 16 MINUTES WEST, 226.9 FEET TO THE NORTH LINE OF THE SOUTHEAST 1/4 OF THE NORTHWEST 1/4; THENCE

EAST ALONG THE NORTH LINE OF THE SOUTHEAST 1/4 OF THE NORTHWEST 1/4, 512.6 FEET TO THE POINTTOWNSHIP 43 NORTH, RANGE 9, EAST OF THE THIRD PRINCIPAL MERIDIAN, IN MCHENRY COUNTY, ILLINOIS.

PARCEL 4:

THE EAST HALF OF THE NORTHEAST 1/4 OF THE NORTHWEST 1/4 (EXCEPT THE EAST 142.00 FEET) OF SECTION 29, TOWNSHIP 43 NORTH, RANGE 9, EAST OF THE THIRD PRINCIPAL MERIDIAN, IN MCHENRY COUNTY, ILLINOIS. (SAID PARCEL CONTAINS 687, 552.68 SQ. FT. = 15.784 ACRES).

Specific Relief Requested:

Requesting a Special Use Permit for the construction use and maintenance of an artificial lake.

Summary of Existing Conditions:

The property is 38.84 acres and the existing pond is 1.98 acres at the 100 year flood hazard area. We propose to fill 3700 square feet of the pond to accommodate the new addition to the Music Room on the west side of the residence. The required compensatory storage for the filled area will be provided in the pond at a rate of 1.5 to 1.0 for the filled area.

The pond also serves as a reservoir for the fire protection system for the residence and the existing pump house and fire protection system will be maintained.

Evidence Supporting the Need for the Special Use Permit: (Section 5-10-7E)

- 1. The existing lake and the proposed modification will not be detrimental or endanger the public health, safety, morals, comfort or general welfare.
- 2. The special use for the lake and the proposed modification will not be injurious to the use and enjoyment of other property in the immediate vicinity for the purposes already permitted, nor substantially diminish and impair property values within the neighborhood.

- The existing take and the proposed modification will not impede the normal and orderly development and improvement of surrounding property for uses permitted in the district.
- 4. The existing lake has adequate utilities, access roads and drainage.
- The existing lake has been located and designed to provide ingress and egress and minimize traffic congestion in the public streets and roads.
- That the special use shall in all other respects conform to the applicable regulations of the district in which it is located, except as such regulations may in each instance be modified by the board of trustees pursuant to the recommendation of the zoning board of appeals.

Conclusion:

Granting the special use permit will allow a small portion of the existing pond to be filled to accommodate the new addition to the residence. The pond capacity will not be reduced as a result of the new work.

All information contained within is true and correct to the best of our knowledge. This petition for the special use permit is respectfully submitted to the Barrington Hills Zoning Board of Appeals by:

By: Mark A. Treiber - Architect

Dated: May 7, 2015

Subscribed and Sworn to Before me this 8th day o

2018

Signature

OFFICIAL SEAL
RENEE D. BETKE
NOTARY PUBLIC, STATE OF ILLINOIS
MY COMMISSION EXPIRES 7-25-2015

my commission expires July 25th 2015.

April 28, 2015

RE: New Addition

Sanfilippo Residence 789 Plum Tree Road

Dear Neighbor:

We hope you are well and looking forward to warmer weather. We are notifying you of a new addition to our residence and modifications to the existing pond that will require a Special Use Permit from the Village. As part of the permit process we are required to notify our neighbors within 250 feet of our property line.

The new addition will be a two story structure of approximately 8,000 square feet on the west side of our existing residence adjacent to the existing pond. The addition will match the design and materials used on the existing residence. We will need to fill a small portion of the pond to provide sufficient space for the new addition.

The modifications to the existing pond will require us to obtain a Special Use Permit from the Village. The Barrington Hills Zoning Board of Appeals will conduct a public hearing on our request on Monday, May 18, 2015 at 7:30pm at the Village Hall at 112 Algonquin Road. You are invited to attend that hearing and will be given an opportunity to present your questions or concerns. You may also submit written comments regarding our request. Please address them to the Zoning Board of Appeals and provide us with a copy.

If you have any questions or would like to see a copy of the proposed plans they are available at the Village Hall for your review.

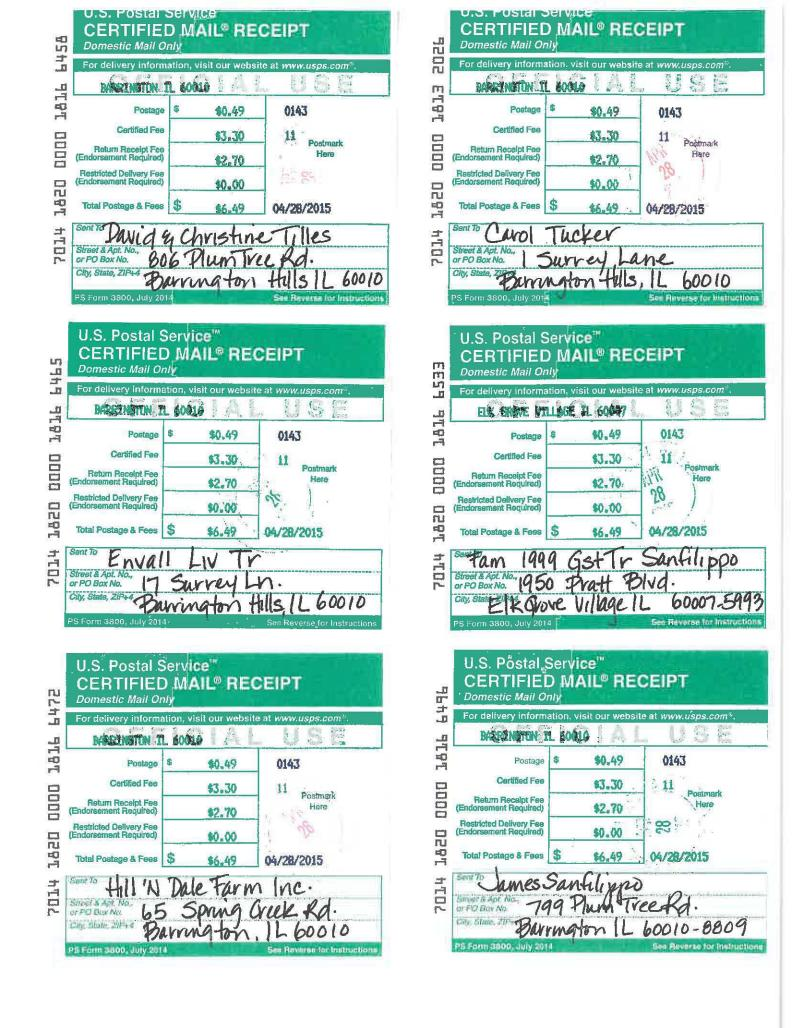
Sincerely,

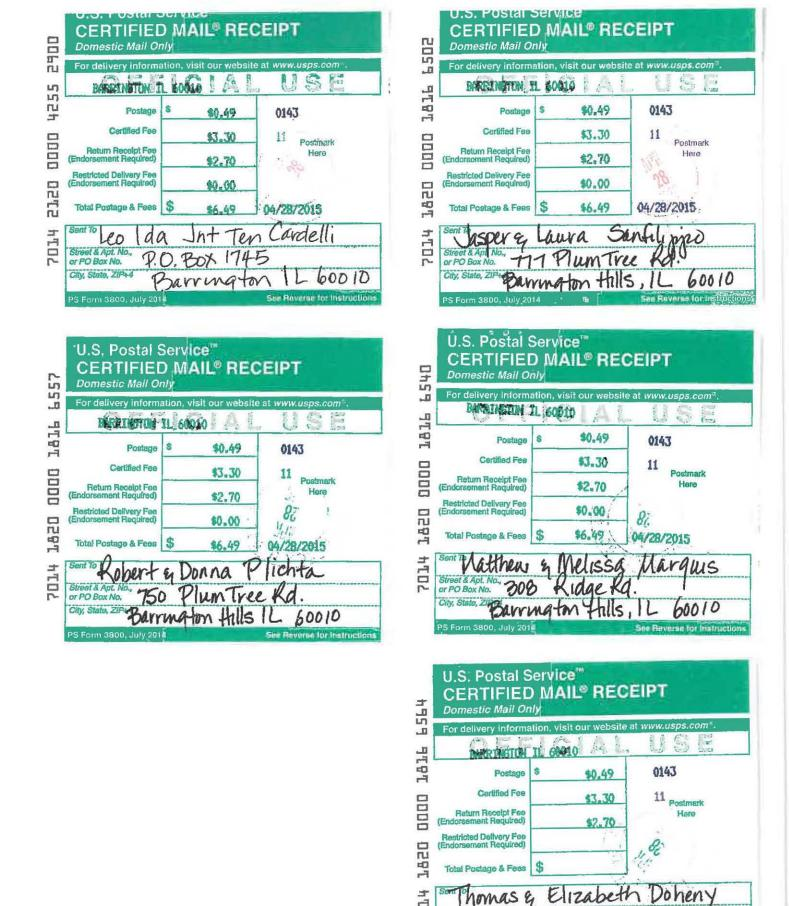
Jeffrey Sanfilippo

Cc: Marian & Jasper Sanfilippo

After Surlippo

789 Plum Tree Road Barrington Hills, IL 60010





BOX NO. 800 Plum Tree Rd.

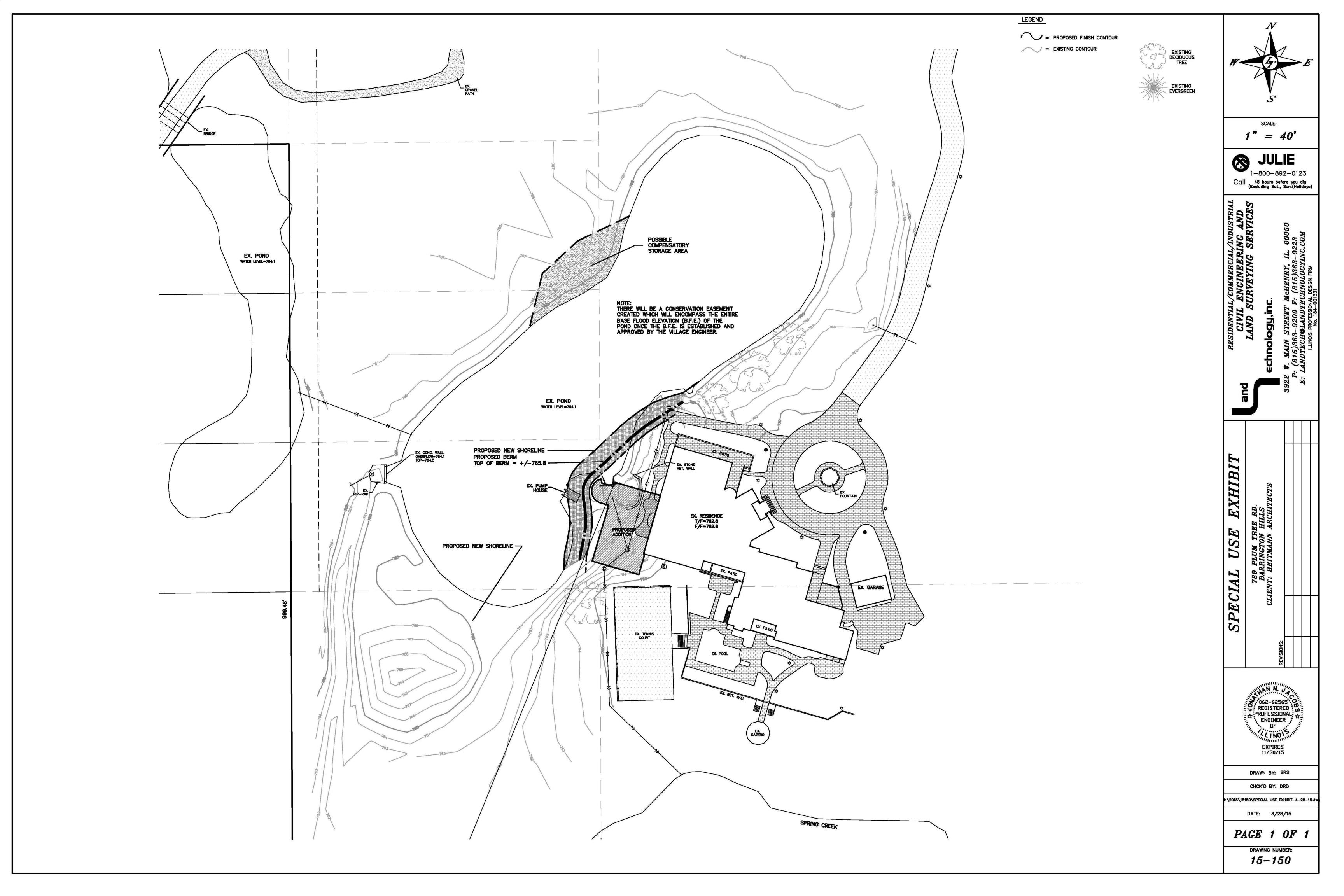
60010

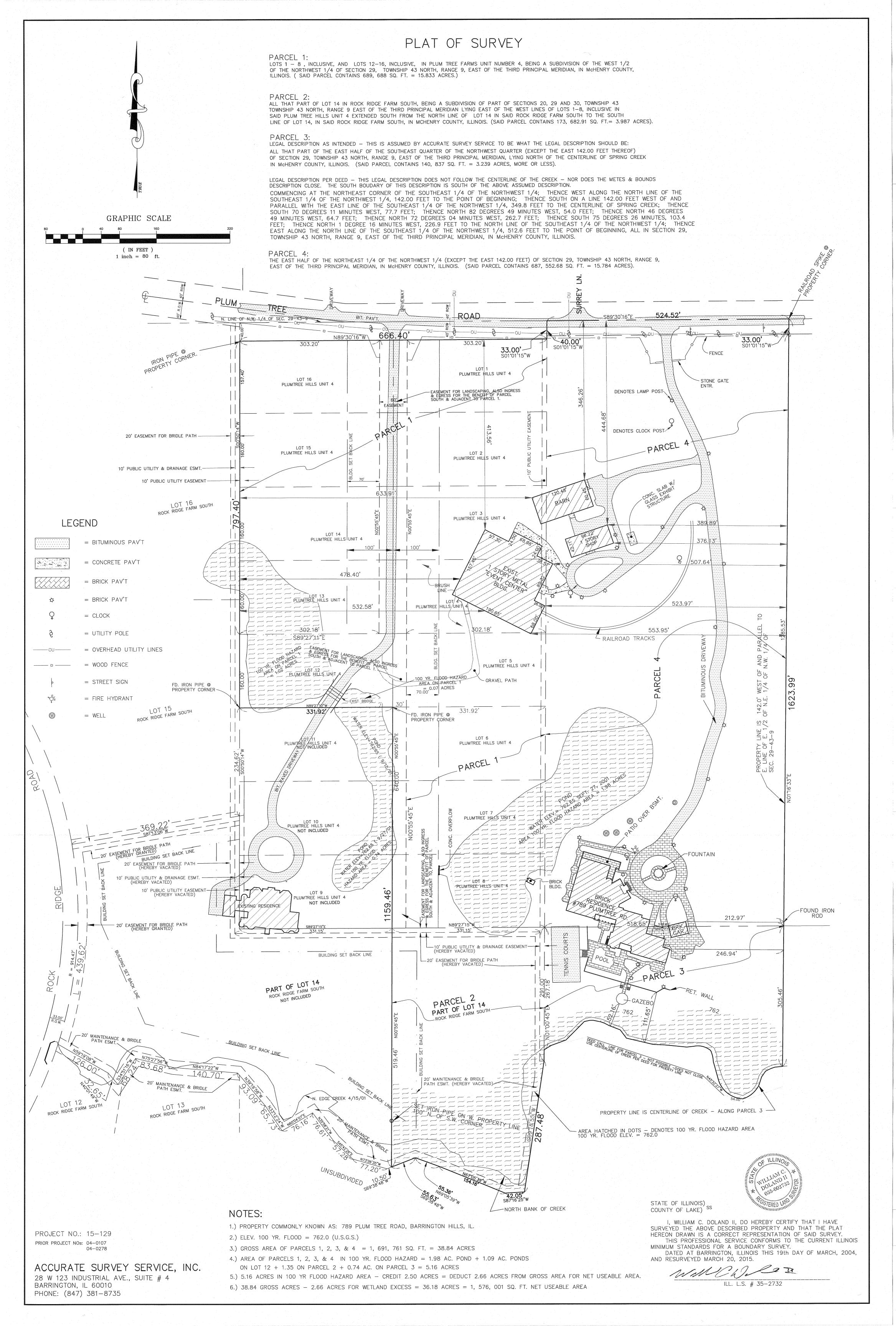
City, State, ZIP Barring fon Hills,

Sanfilippo Addition HAI #215002

Parcel Number	Owner	Mail To Address 1	Mail To City	Site Address Street	Site Address City
20-20-376-005	CAROL TUCKER	1 SURREY LN	BARRINGTON HILLS, IL 60010	1 SURREY LN	BARRINGTON HILLS, IL
20 20 376 005	CAROL TUCKER	1 SURREY LN	BARRINGTON HILLS, IL 60010	1 SURREY LN	BARRINGTON HILLS, IL
20-20-376-003	DAVID H CHRISTINE L TILLES	806 PLUM TREE RD	BARRINGTON HILLS, IL 60010	806 PLUM TREE RD	BARRINGTON HILLS, IL
20-20-377-005	ENVALL LIV TR	17 SURREY LN	BARRINGTON HILLS, IL 60010	17 SURREY LN	BARRINTON HILLS, IL
20-20-377-005	ENVALL LIV TR	17 SURREY LN	BARRINGTON HILLS, IL 60010	17 SURREY LN	BARRINTON HILLS, IL
20-29-126-014	FAM 1999 GST TR SANFILIPPO	1950 PRATT BLVD	ELK GROVE VLG, IL 600075993	PLUM TREE RD	BARRINGTON, IL
20 29 126 015	FAM 1999 GST TR SANFILIPPO	1950 PRATT BLVD	ELK GROVE VLG, IL 600075993	PLUM TREE RD	BARRINGTON, IL
20-29-126-016	FAM 1999 GST TR SANFILIPPO	1950 PRATT BLVD	ELK GROVE VLG, IL 600075993	807 PLUMTREE RD	BARRINGTON, IL
20-29-126-017	FAM 1999 GST TR SANFILIPPO	1950 PRATT BLVD	ELK GROVE VLG, IL 600075993	PLUM TREE RD	BARRINGTON, IL
20-29-126-018	FAM 1999 GST TR SANFILIPPO	1950 PRATT BLVD	ELK GROVE VLG, IL 600075993	PLUM TREE RD	BARRINGTON, IL
20-29-127-002	FAM 1999 GST TR SANFILIPPO	1950 PRATT BLVD	ELK GROVE VLG, IL 600075993		
20 29 127 002	FAM 1999 GST TR SANFILIPPO	1950 PRATT BLVD	ELK GROVE VLG, IL 600075993		
20-29-127-002	FAM 1999 GST TR SANFILIPPO	1950 PRATT BLVD	ELK GROVE VLG, IL 600075993		
20-29-127-003	FAM 1999 GST TR SANFILIPPO	1950 PRATT BLVD	ELK GROVE VLG, IL 600075993	PLUM TREE RD	BARRINGTON, IL
20-29-127-003	FAM 1999 GST TR SANFILIPPO	1950 PRATT BLVD	ELK GROVE VLG, IL 600075993	PLUM TREE RD	BARRINGTON, IL
20-29-127-003	FAM 1999 GST TR SANFILIPPO	1950 PRATT BLVD	ELK GROVE VLG, IL 600075993	PLUM TREE RD	BARRINGTON, IL
20-29-176-002	FAM 1999 GST TR SANFILIPPO	1950 PRATT BLVD	ELK GROVE VLG, IL 600075993	789 PLUMTREE RD	BARRINGTON, IL
20-29-176-002	FAM 1999 GST TR SANFILIPPO	1950 PRATT BLVD	ELK GROVE VLG, IL 600075993	789 PLUMTREE RD	BARRINGTON, IL
20-29-176-002	FAM 1999 GST TR SANFILIPPO	1950 PRATT BLVD	ELK GROVE VLG, IL 600075993	789 PLUMTREE RD	BARRINGTON, IL
20-29-176-005	FAM 1999 GST TR SANFILIPPO	1950 PRATT BLVD	ELK GROVE VLG, IL 600075993	PLUM TREE RD	BARRINGTON HILLS, IL
20-29-176-005	FAM 1999 GST TR SANFILIPPO	1950 PRATT BLVD	ELK GROVE VLG, IL 600075993	PLUM TREE RD	BARRINGTON HILLS, IL
20 29 176 005	FAM 1999 GST TR SANFILIPPO	1950 PRATT BLVD	ELK GROVE VLG, IL 600075993	PLUM TREE RD	BARRINGTON HILLS, IL
20-29-176-003	HILL 'N DALE FARM INC	65 SPRING CREEK RD	BARRINGTON, IL 60010		
20-29-176-003	HILL 'N DALE FARM INC	65 SPRING CREEK RD	BARRINGTON, IL 60010		
20-29-176-003	HILL 'N DALE FARM INC	65 SPRING CREEK RD	BARRINGTON, IL 60010		
20-29-126-019	JAMES SANFILIPPO	799 PLUMTREE RD	BARRINGTON, IL 600108809	PLUMTREE RD	BARRINGTON, IL
20 29 126 020	JAMES SANFILIPPO	799 PLUMTREE RD	BARRINGTON, IL 600108809	PLUMTREE RD	BARRINGTON, IL
20-29-126-021	JAMES SANFILIPPO	799 PLUMTREE RD	BARRINGTON, IL 600108809	799 PLUMTREE RD	BARRINGTON, IL
20-29-176-006	JAMES SANFILIPPO	799 PLUMTREE RD	BARRINGTON, IL 600108809	799 PLUMTREE RD	BARRINGTON HILLS, IL
20-29-200-001	JASPER BRIAN LAURA SANFILIPPO	777 PLUM TREE RD	BARRINGTON HILLS, IL 60010	777 PLUM TREE RD	BARRINGTON HILLS, IL
20-29-200-001	JASPER BRIAN LAURA SANFILIPPO	777 PLUM TREE RD	BARRINGTON HILLS, IL 60010	777 PLUM TREE RD	BARRINGTON HILLS, IL
20-20-377-006	LEO IDA JNT TEN CARDELLI	PO BOX 1745	BARRINGTON, IL 60010	780 PLUM TREE RD	BARRINGTON HILLS, IL
20-29-200-012	MATTHEW G/MELISSA A MARQUIS	308 RIDGE RD	BARRINGTON HILLS, IL 60010	308 RIDGE RD	BARRINGTON HILLS, IL
20-29-200-012	MATTHEW G/MELISSA A MARQUIS	308 RIDGE RD	BARRINGTON HILLS, IL 60010	308 RIDGE RD	BARRINGTON HILLS, IL

20-20-451-002	ROBERT DONNA PLICHTA	750 PLUM TREE RD	BARRINGTON HILLS, IL 60010	750 PLUM TREE RD	BARRINGTON HILLS, IL
20-20-376-004	THOMAS M ELIZABETH A DOHENY	800 PLUM TREE RD	BARRINGTON HILLS, IL 60010	800 PLUM TREE RD	BARRINGTON HILLS, IL
20 20 376 004	THOMAS M ELIZABETH A DOHENY	800 PLUM TREE RD	BARRINGTON HILLS, IL 60010	800 PLUM TREE RD	BARRINGTON HILLS, IL





Village Clerk Village of Barrington Hills 112 Algonquin Road Barrington Hills, IL

May 7, 2015

RE: New Addition

Sanfilippo Residence 789 Plum Tree Road

This letter will serve as my authorization to have Karl Heitman or Mark Treiber of Heitman Architects Inc. submit the application for the Special Use Permit on my behalf.

Please feel free to contact me if you have any questions or need additional information from me.

Sincerely,

Jeffrey Sanfilippo



May 14, 2015



625 Forest Edge Drive, Vernon Hills, IL 60061
Tel 847.478.9700 Fax 847.478.9701

www.gha-engineers.com

Ms. Wendi Frisen
Building & Zoning Enforcement Department
Village of Barrington Hills
112 Algonquin Road
Barrington Hills, Illinois 60010

Re: 789 Plum Tree

Special Use Exhibit Review

Dear Ms. Frisen:

We have reviewed the special use exhibit provided for the proposed modifications to the artificial pond at the above referenced address. As the plan provided is conceptual at this point our comments will be general in nature. It is our understanding that detailed engineering plans will be provided if the applicant's request for a special use permit is approved by the ZBA.

The existing pond on the site is approximately 2 acres and accepts runoff from a tributary area that is relatively small compared to the surface area of the pond. The pond has an outlet structure which routes excess runoff directly to Spring Creek at the south end of the property. The base flood elevation of the pond has not previously been studied.

The policy of the Village is to require a special use permit for new ponds or modifications to existing ponds that exceed 500 square feet in size. Based on the submitted materials, the proposed addition to the residence at 789 Plum Tree will impact approximately 3700 square feet of the existing pond along its east shoreline. The applicant proposes to provide compensatory storage for the areas of the pond that will be filled, and modifications to the pond outlet structure will be needed due to the addition.

Based on our review, it is anticipated that the discharge characteristics of the pond will not be altered significantly, if at all, by the proposed pond modifications. The final engineering plans will be required to demonstrate that (1) sufficient compensatory storage is provided to maintain the existing storage volume within the ponds, (2) appropriate soil erosion & sedimentation control measures are provided so that sediment is not discharged into Spring Creek during construction, and (3) the proposed pond modification and construction operations shall follow the requirements of the Lake County Watershed Development Ordinance.

Sincerely,

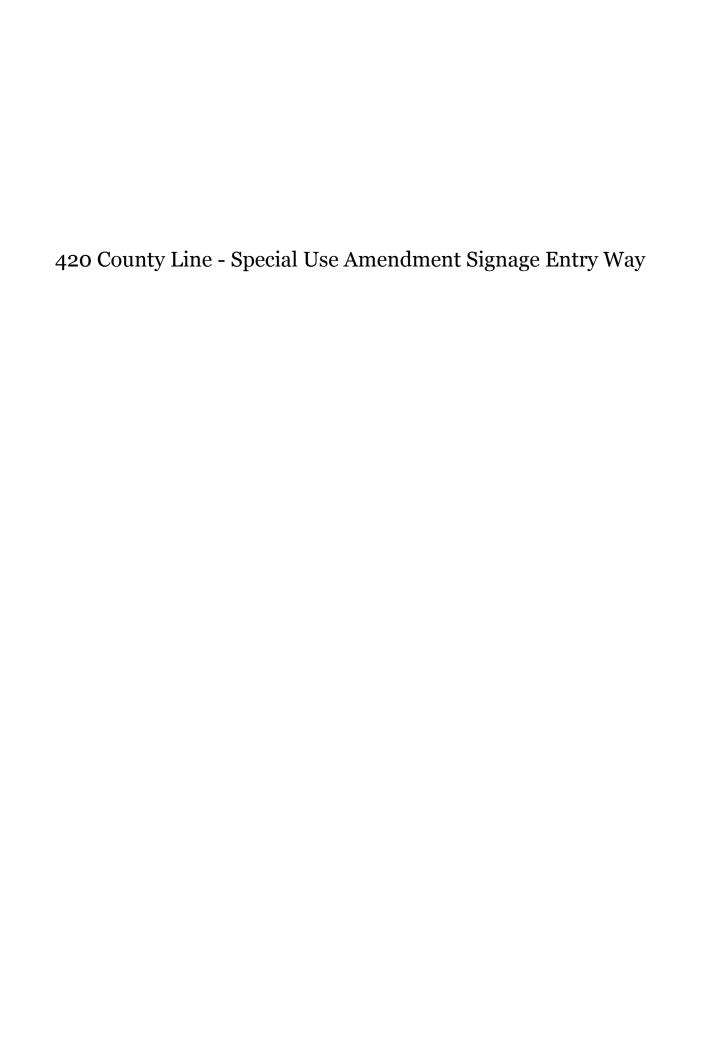
Gewalt Hamilton Associates, Inc.

Daniel J. Strahan, P.E., CFM

Village Engineer

cc: Robert Kosin, Village of Barrington Hills Trustee Colleen Konicek Hanigan, ZBA Liason

9355.600 789 Plum Tree- Special Use Exhibit Review



President
MARTIN J. McLAUGHLIN

Trustees
FRITZ GOHL, Pro-Tem
JOSEPH S. MESSER
KAREN S. SELMAN
PATTY MERONI
COLLEEN KONICEK
MICHAEL HARRINGTON

DOLORES G. TRANDEL, Village Clerk



112 ALGONQUIN ROAD BARRINGTON HILLS, ILLINOIS 60010-5199 www.barringtonhills-il.gov TELEPHONE (847) 551-3000

FACSIMILE (847) 551-3050

POSTED NOTICE- ZONING BOARD OF APPEALS

The Zoning Board of Appeals, in acting upon variations, special uses, amendments of the zoning ordinance, or appeals from action taken by the Zoning Enforcement Officer, hears all such cases at a public hearing at which neighboring property owners have a right to be heard.

If the subject to the hearing, as stated below, is of concern to you, you will have an opportunity to fully express your opinions whether for or against. For your guidance, a copy of the Zoning Ordinance is available in the Village Hall.

If it is inconvenient for you to appear at the hearing, you may file your opinion by letter, giving the street and lot number of the property owned by you and for what it is now used. Please state fully what your position is regarding the subject.

You are, by this posting, notified that the subject stated below will be heard at a public hearing at the Village Hall of Barrington Hills. 112 Algonquin Road, Barrington Hills, Illinois 60010-5199.

Date and Time of Hearing: Monday, May 18, 2015 at 7:30 p.m.

Applicant: Bellarmine Jesuit Retreat House Corporation **Address:** 420 County Line Road, Barrington Hills, IL

Subject: Amend Special Use for religious institution to install entryway signage at its

facility on County Line Road

Judith K. Freeman, Chairman Zoning Board of Appeals Village of Barrington Hills Publication Date: April 30, 2015

Defore the Zoning Board of Section (A)

Defore the Zoning Board of Section (A)

Notice is hereby given that a Public Hearing will be held on Monday May (8) 2013 at 7:30 p.m. or as soon thereofter of the mother may be heard by the Zoning Board of Appeals of the Village Hall, 117 Aligonquin Road, concerning the application for an amendment of a Special Use being a religious institution at 420 W. County Line Road (5) subject Property (7), subject to the provisions of Section 5:03-70 the Zoninitution of 40 W. County Line Road (5) subject Property (7), subject to the provisions of Section 5:03-70 the Zoninitution of 40 W. County Line Road (5) subject Property which the Installation of entry way signage. Pursuant to Section 5:43-30 the Village Code, Special Uses Proprised to the Property which is nistallation of entry way signage. Pursuant to Section 5:43-30 the Village Code, Special Use. The Subject Property which is approximately 79 acres in size on which is located deletemosynary institution. Subject Property which is approximately 79 acres in size on which is located deletemosynary institution. An application for the amendment has been field to address the provisions of Section 5:40-40 and the time of the Special Use under the ownership of the Beilarmine Jesuit Refreat House Corporation. An application for the amendment has been field to address the provisions of the subject Property which the Subject Pr

CERTIFICATE OF PUBLICATION

Paddock Publications, Inc.

Daily Herald

Corporation organized and existing under and by virtue of the laws of
the State of Illinois, DOES HEREBY CERTIFY that it is the publisher
of the DAILY HERALD. That said DAILY HERALD is a secular
newspaper and has been circulated daily in the Village(s) of
Algonquin, Antioch, Arlington Heights, Aurora, Barrington,
Barrington Hills, Lake Barrington, North Barrington, South Barrington,
Bartlett, Batavia, Buffalo Grove, Burlington, Campton Hills,
Carpentersville, Cary, Deer Park, Des Plaines, South Elgin, East Dundee,
Elburn, Elgin, Elk Grove Village, Fox Lake, Fox River Grove, Geneva,
Gilberts, Grayslake, Green Oaks, Gurnee, Hainesville, Hampshire,
Hanover Park, Hawthorn Woods, Hoffman Estates, Huntley, Inverness,
Island Lake, Kildeer, Lake Villa, Lake in the Hills, Lake Zurich,
Libertyville, Lincolnshire, Lindenhurst, Long Grove, Mt. Prospect,
Mundelein, Palatine, Prospect Heights, Rolling Meadows, Round Lake,
Round Lake Beach, Round Lake Heights, Round Lake park, Schaumburg,
Sleepy Hollow, St. Charles, Streamwood, Tower Lakes, Vernon Hills,
Volo, Wauconda, Wheeling, West Dundee, Wildwood, Sugar Grove,
North Aurora

County(ies) of Cook, Kane, Lake, McHenry

and State of Illinois, continuously for more than one year prior to the date of the first publication of the notice hereinafter referred to and is of general circulation throughout said Village(s), County(ies) and State.

I further certify that the DAILY HERALD is a newspaper as defined in "an Act to revise the law in relation to notices" as amended in 1992 Illinois Compiled Statutes, Chapter 7150, Act 5, Section 1 and 5. That a notice of which the annexed printed slip is a true copy, was published April 30, 2015 in said DAILY HERALD.

IN WITNESS WHEREOF, the undersigned, the said PADDOCK PUBLICATIONS, Inc., has caused this certificate to be signed by, this authorized agent, at Arlington Heights, Illinois.

PADDOCK PUBLICATIONS, INC. DAILY HERALD NEWSPAPERS

Authorized Agent

Control # 4406022

VBH ZONING ORDINANCE

5-10-7: SPECIAL USES:

- (A) Purpose: The development and execution of a zoning ordinance is based upon the division of the Village into districts, within which districts the use of land and buildings and the bulk and location of buildings and structures in relation to the land are substantially uniform. It is recognized, however, that there are special uses which, because of their unique characteristics, cannot be properly classified in any particular district or districts without consideration, in each case, of the impact of those uses upon neighboring land and of the public or private need for the particular use at the particular location. Such special uses fall into two (2) categories:
- 1. Uses publicly operated or traditionally affected with a public interest.
- 2. Uses entirely private in character but of such an unusual nature that their operation may give rise to unique problems with respect to their impact upon neighboring property or public facilities.
- (B) Initiation of Special Use: An application for a special use may be made by the owner of the subject property, or by another person having an interest therein with the written concurrence of the owner thereof, to use said property for one or more of the special uses provided for in this Zoning Title in the zoning district in which the land is situated.
- (C) Application for Special Use: An application for a special use shall be filed in writing with the Enforcing Officer. The application shall contain such information as the Zoning Board of Appeals may from time to time, by rule, require. Notice of the time and place of such public hearing shall be published at least once, not less than fifteen (15) days nor more than thirty (30) days before the hearing in a newspaper of general circulation in the Village. The published notice may be supplemented by such additional form of notice as the Board, by rule, may require.
- (D) Authorization: For each application for a special use the Zoning Board of Appeals shall report to the Board of Trustees of the Village its findings and recommendations, including the stipulations of additional conditions and guarantees that such conditions will be complied with when they are deemed necessary for the protection of the public interest.

The Board of Trustees may grant or deny any application for a special use; provided, however, that in the event of written protest against any proposed special use, signed and acknowledged by the owners of twenty percent (20%) of the property adjacent to the property proposed for a special use, and filed with the Village Clerk, such special use shall not be granted except by the favorable vote of two-thirds (2/3) of all the members of the Board of Trustees.

- (E) Standards: No special use shall be recommended by the Zoning Board of Appeals unless said Board shall find:
- 1. That the establishment, maintenance or operation of the special use will not be detrimental to or endanger the public health, safety, morals, comfort or general welfare.

VBH ZONING ORDINANCE

[(E) Standards: con't]

- 2. That the special use will not be injurious to the use and enjoyment of other property in the immediate vicinity for the purposes already permitted, nor substantially diminish and impair property values within the neighborhood.
- 3. That the establishment of the special use will not impede the normal and orderly development and improvement of surrounding property for uses permitted in the district.
- 4. That adequate utilities, access roads, drainage and/or other necessary facilities have been or are being provided.
- 5. That adequate measures have been or will be taken to provide ingress and egress so designed as to minimize traffic congestion in the public streets and roads.
- 6. That the special use shall in all other respects conform to the applicable regulations of the district in which it is located, except as such regulations may in each instance be modified by the board of trustees pursuant to the recommendation of the zoning board of appeals.
- (F) Conditions And Guaranties: Prior to the granting of any special use, the zoning board of appeals may recommend, and the board of trustees shall stipulate, such conditions and restrictions upon the establishment, location, construction, maintenance and operation of the special use as deemed necessary for the protection of the public interest and to secure compliance with the standards and requirements specified in subsection (E) of this section. In all cases in which special uses are granted, the board of trustees shall require such evidence and guaranties as it may deem necessary as proof that the conditions stipulated in connection therewith are being, and will be, complied with.

Statement of Intent for Special Use Identification Signs for Bellarmine

Sign City, Corp. has been contracted by Bellarmine Jesuit Retreat House to fabricate and install two 32" tall, 114" wide, 6" deep aluminum signs at their main entrance at 420 W. County Line Road for better identification. Better identification for the Bellarmine entrance will reduce driving hazards near the driveway on County Line Road for all drivers in the area. Bellarmine has 50 – 75 new visitors every Friday afternoon and early evening. Many factors listed below contribute to drivers braking quickly and stopping to make turn into the Bellarmine entrance. Many new visitors currently drive past the driveway due to the low visibility of the driveway. The drivers must then find a way to turn around on Lake County Line Road which is only a two lane road.

Hazards of lack of identification signs for County Line Road driveway:

- A. Lake Cook Road is a two lane road.
- B. 50 miles per hour speed limit.
- C. Stopping distance for 50 60 mph is 175 240 feet, longer when wet.
- D. No shoulders on sides of road.
- E. No left-hand turn lanes.
- F. No right-hand turn lanes.
- G. No street lights.
- H. Closest stop light from East is .6 miles.
- I. Closest stop light from West is 4.9 miles.

Specs for proposed identification signs:

- J. Sign cabinet is 32" tall, 114" wide, 6" deep.
- K. All aluminum fabrication for sign cabinet.
- L. Cabinet is sprayed satin black with Matthews acrylic polyurethane paint.
- M. 8" tall, .375" thick acrylic letters for 'Bellarmine'.
- N. Engineer grade reflective white vinyl applied to 'Bellarmine' letters.
- O. Recommended viewing distance for an 8" letter is 247'.
- P. Other graphics on sign cabinet are 3M high performance vinyl.
- Q. Sign is installed on top of existing stone structures.
- R. Column is 67" tall, 36" square with limestone top.

- S. Wall is 19" x 148" x 15" with limestone top.
- T. Wall is curved. Approximate 30' radius.
- U. Cabinet is curved to match curve of wall.
- V. Cabinet is installed with stainless steel mechanical fasteners.
- W. White LEDs installed on aluminum bracket along top of cabinet.
- X. The brightness of each LED is .05 watts. Approx. 35 LEDs for each cabinet.
- Y. Aluminum bracket is angled (25 degrees) towards cabinet, away from street.
- Z. An on/off timer for LEDs will be installed.

Each of the Barrington Hills Special Use Standards below has been met:

- (E) Standards: No special use shall be recommended by the Zoning Board of Appeals unless said Board shall find:
- 1. That the establishment, maintenance or operation of the special use will not be detrimental to or endanger the public health, safety, morals, comfort or general welfare.
- 2. That the special use will not be injurious to the use and enjoyment of other property in the immediate vicinity for the purposes already permitted, nor substantially diminish and impair property values within the neighborhood.
- 3. That the establishment of the special use will not impede the normal and orderly development and improvement of surrounding property for uses permitted in the district.
- 4. That adequate utilities, access roads, drainage and/or other necessary facilities have been or are being provided.
- 5. That adequate measures have been or will be taken to provide ingress and egress so designed as to minimize traffic congestion in the public streets and roads.
- 6. That the special use shall in all other respects conform to the applicable regulations of the district in which it is located, except as such regulations may in each instance be modified by the board of trustees pursuant to the recommendation of the zoning board of appeals.

ERIN MAIORCA
OFFICIAL SEAL
Notary Public, State of Illinois
My Commission Expires
August 19, 2017

4-28-2013



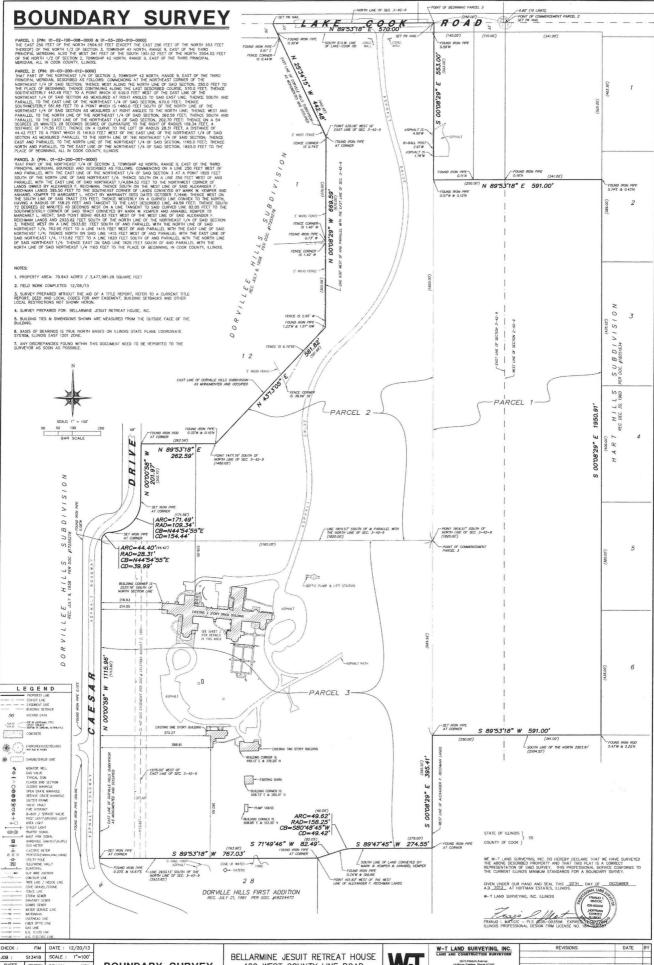
Purpose of Special Use Permit for two signs for Bellarmine Jesuit Retreat House

Bellarmine Jesuit Retreat House has contacted Sign City, Corp. to apply for a Special Use Permit with the Village of Barrington Hills. The purpose for the Special Use Permit is to reduce traffic hazards of drivers not being able to locate the Bellarmine entrance safely. Sign City, Corp. proposes to fabricate two 32" x 114" x 6" aluminum cabinets with vinyl graphics and acrylic letters applied to one side. The two new signs will be installed on existing exterior stone structures facing County Line Road. They will have low wattage white LED lights installed at the top of the signs illuminating the face of the signs for identification for drivers looking for the Bellarmine entrance. Due to the low visibility of the entrance currently in a 50 mph zone, many drivers brake suddenly when they see the entrance or pass the entrance and have to attempt a U-turn on County Line Road where there are no safe areas to turn around. The new signs with illumination would help all drivers identify the entrance into Bellarmine Jesuit Retreat House in a safe manner to themselves and all drivers in the area.









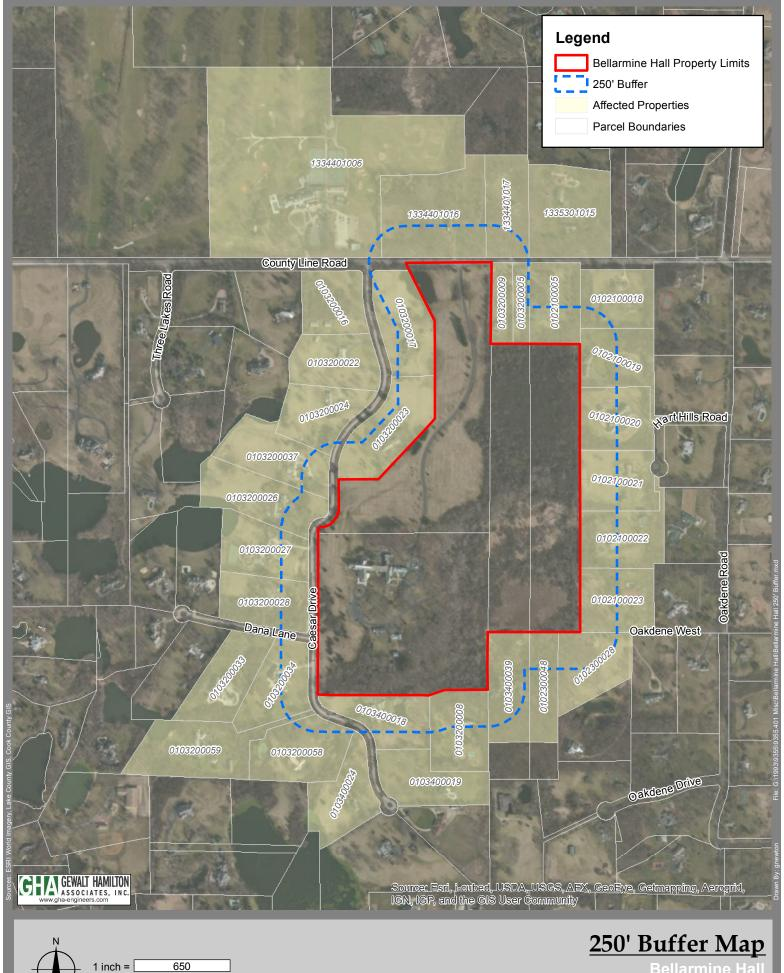
JOB BOUNDARY : FIM OF TWO SHEETS FIELD WORK : MS

BOUNDARY SURVEY

420 WEST COUNTY LINE ROAD BARRINGTON, ILLINOIS 60010



V-T LAND SURVEYING, INC.	REVISIONS	DATE	H
AND AND CONSTRUCTION SURVEYORS			I
2675 Pratum Avenue			Т
Hofman Estates, Since (0192 PH (224) 293-6333 FAX: (224) 293-6444			
www.wtengineering.com			
IL. License No.: 184-094387 Exp: 04/30/15			T
2013 W.T LAND SUBSECONG INC			\neg





Feet

PIN	Owner Name	Mail Address	Mail City	Mail Zip	Site Address
0103200034	2M DEVELOPMENT INC NA	145 W.MAIN ST.	BARRINGTON IL	60010	411 CAESAR DR
1334401006	BARRINGTON HILLS COUNTRY CLUB	300 COUNTY LINE RD	BARRINGTON	60010-9635	27300 COUNTY LINE RD
0102100023	BELL TRUST NA	204 OAKDENE WEST RD	BARRNGTN HLS IL	60010	204 OAKDENE DR
0102300028	CHRIS L EMDE	217 OAKDENE DR	BARRINGTON IL	60010	217 OAKDENE DR
0103200028	COTTING TRUST NA	417 DANA LN	BARRINGTON IL	60010	417 DANA LN
0103400024	CRAIG A TERRILL	419 CAESAR DR	BARRNGTON HL IL	60010	419 CAESAR DR
0103200027	DONNA & BILL HOWARTH	415 CAESAR DR	BARRINGTON IL	60010	415 CAESAR DR
0103200037	DOUGLAS HIDDING	412 CAESAR DR	BARRINGTON IL	60010	412 CAESAR DR
0103200059	EDWARD TILLY	417 CAESAR DR	BARRINGTON IL	60010	417 CAESAR DR
0102100022	GEORGE A MELLON	22 HART HILLS RD	BARRINGTON IL	60010	22 HART HILLS RD
0102100018	HARRIS NA TRUSTEE NA	427 W COUNTYLINE RD	BARRINGTN HL IL	60010	427 COUNTY LINE RD
0103200058	JAMES & KATHLEEN KUBIK	418 CAESAR DR	BARRINGTON IL	60010	418 CAESAR DR
0103200026	JAMES F MCDONALD	414 CAESAR DR	BARRINGTON IL	60010	414 CAESAR DR
0103200008	JAMES P KNORRING	223 OAKDENE RD	BARRINGTON IL	60010	223 OAKDENE DR
0103200033	JAMES PALKA	420 DANA LN	BARRINGTN HL IL	60010	420 DANA LN
1334401017	JOHN T & EWA PITCHER	PO BOX 183	BARRINGTON HILLS	60011	6 COUNTY LINE RD
1335301015	JOHN W BLANEY	5 COUNTY LINE RD	BARRINGTON	60010-2613	5 COUNTY LINE RD
0103200023	JONES TRUST NA	422 CAESAR DR	BARRINGTON IL	60010	422 CAESAR DR
0102100020	JOSEPH M DULLA	16 HART HILLS RD	BARRINGTON IL	60010	16 HART HILLS RD
0102100021	MELLON ENTERPRISES LLC NA	22 HART HILLS RD	BARRINGTN HL IL	60010	20 HART HILLS RD
0103200016	NOTTKE TRUST NA	404 CAESAR DR	BARRINGTON IL	60010	404 CAESAR DR
0103200022	NOTTKE TRUST NA	404 CAESAR DR	BARRINGTON IL	60010	404 CAESAR DR
0103200024	OLE K & ELLEN NILSSEN	408 CAESAR DR	BARRINGTON IL	60010	408 CAESAR DR
1334401016	ROBERT HEATON	7 COUNTY LINE RD	BARRINGTON	60010-2613	7 COUNTY LINE RD
0103200005	ROBERT A HAGGLUND	424 W COUNTY LINE RD	BARRINGTON IL	60010	COUNTY LINE RD
0102100005	ROBERT A HAGGLUND	424 W COUNTY LINE RD	BARRINGTON IL	60010	424 COUNTY LINE RD
0103400019	ROBERT K WILMOUTH	429 CEASAR DR	BARRINGTON IL	60010	429 CAESAR DR
0102100019	SINGER TRUST NA	14 HART HILLS RD	BARRINGTON IL	60010	14 HART HILLS RD
0103200017	STEPHAN BALLOT	425 CAESAR DR	BARRNGTN HLS IL	60010	425 CAESAR DR
0102300048	T J & K G CLONEY	421 CONCORD LN	N BARRINGTON IL	60010	220 OAKDENE RD
0103400039	TERENCE CLONEY	421 CONCORD LN	N BARRINGTON IL	60010	220 OAKDENE DR
0103200009	THOMAS ARNS	422 COUNTY LINE RD	BARRNGTN HLS IL	60010	422 LAKE COOK RD
0103400018	WALTER E SMITHE III	428 CAESAR DR	BARRINGTON IL	60010	428 CAESAR DR


BELLARMINE JESUIT RETREAT HOUSE

420 West County Line Road Line Road • Barrington, Illinois 60010-4011 847-381-1261 • 847-381-4695 Fax

email: bellarmine@jesuitretreat.org • www.jesuitretreat.org

Monday, April 27, 2015

Dear Barrington Hills Village Representatives,



Please know that we have authorized Rob Prigge with Sign City to apply for a Special Use Permit on behalf of Bellarmine Jesuit Retreat House. This application is related to the desire to improve our entrance signage.

If you have any questions, please do not hesitate to contact me at the retreat house or via e-mail emaiorca@jesuitretreat.org.

Sincerely,

Erin Maiorca

Associate Director

ORGANIZATIONAL RESOLUTIONS OF THE DIRECTORS OF BELLARMINE JESUIT RETREAT HOUSE, INC.

September 9, 2013

The Board of Directors (the "Board") of Bellarmine Jesuit Retreat House, Inc. (the "Corporation"), an Illinois not for profit corporation, shall consider the following resolutions at a duly convened organizational meeting held in accordance with the Illinois General Not For Profit Corporation Act of 1986, as amended and restated from time to time, and if passed, the following resolutions shall be entered into the corporate minute book as an exhibit to the meeting minutes for the Board Meeting held on the date first written above:

ARTICLES OF INCORPORATION

RESOLVED, that the Articles of Incorporation of the Corporation, approved by the Corporate Members as of June 20, 2013 (the "*Certificate*") and filed with the Secretary of State for the state of Illinois on May 16, 2013, are hereby adopted by the Board and appended to these minutes for inclusion in the official records of the Corporation.

BYLAWS

RESOLVED, that the Bylaws of the Corporation in the form attached hereto as Exhibit A are hereby ratified and affirmed and deemed adopted as of June 20, 2013.

OFFICERS

RESOLVED, that the following persons be, and they hereby are, acknowledged or elected as officers of the Corporation, to serve until the next annual meeting or until their successors are duly elected and have qualified:

President Rev. Paul Macke, S.J.

Vice-President Mr. John Kurkowski

Secretary/Treasurer Ms. Erin Maiorca

WITHHOLDING TAXES

RESOLVED, that the President and the Treasurer of the Corporation be, and are hereby, authorized and directed to consult with the bookkeeper, auditors and attorneys of the Corporation in order to be fully informed as to, and to collect and pay promptly when due, all withholding taxes which the Corporation may now be (or hereafter become) liable.



We the residents of Barrington Hills submit this petition to the Barrington Hills Village Board and to the Zoning Board of Appeals in the matter of the "789 Plum Tree Road – Special Use Artificial Lake" permit scheduled for Public Hearing on May 18, 2015:

Wherefore the Rules of Notice and Petition sets forth specifications and rules which the petitioner must comply with and rule (9) states that "No publication shall be made or hearing scheduled until the petitioner conforms to all of the rules..."

Wherefore the Following Rules, as enumerated below according to the specific rules that are violated, were not complied with:

Rule (1) The original and eight copies of the petition were not filed or submitted 30 days in advance of the hearing date. The date of the Notary letter on the petition is May 8th, 2015, only 10 days before the Public Hearing.

Rule (2) The original signed petition was not signed by the owners, Marian and Jasper Sanfilippo. The petition is signed by the architect, Mark A. Treiber, with an authorization letter from a neighbor to the property identified as Jeffrey Sanfilippo. Jeffrey Sanfilippo fails to identify his interest in the property or authorization to assign a third party to certify the Special Use petition.

Rule (3) The petition is not properly sworn as the assignment for Mark A Treiber was not made by the property owners.

Rule (5) Evidence is not provided in the petition requiring that "soil boring data, elevation and/or topographical surveys and engineering studies addressing existing and changed conditions for drainage, topography, vegetation, etc" has been complied with. In the letter dated May 14th 2015 from village engineer "Daniel Strahan specifically states his comments are general in nature because the final plans have not been submitted and the base flood elevation of the pond has not previously been studied.

Rule (6) b. The petition improperly identifies the owners of 20-20-377-005 as "Enval Liv Tr". The current owners of 20-20-377-005 were not properly identified or notified of this action.

Rule (6) e. Factual statements supporting this requested relief are insufficient or lacking all together as they fail to completely identify the waterways and tributaries that the artificial lake in question are fed by or drain into and will impact. The soil studies have not been conducted and final engineering plans have not been submitted.

Rule (7) (a) Petitioner has failed to serve all owners of contiguous or adjoining properties within 250 feet. And Petitioner has failed to "provide evidence of proper service of the notices at least business days prior to the hearing by submitting the cancelled certified mail receipts and signed return cards or an affidavit of personal notice to adjacent property owners"

Rule (7)(b) "proper notice to state or federal agencies": All impact to Spring Creek and other affected tributaries should be noticed and evaluated by the appropriate federal and state agencies to assure other properties and waterways are not impacted. Petitioner has either failed to provide evidence of notice or failed to notify altogether state or federal agencies who would be concerned about the impact to Spring Creek and various tributaries of this special use variation.

Rule (7) (c) The petitioner has egregiously failed to comply with the requirements of their petition for a special use variance and has caused significant inconvenience to parties and witnesses by pushing forward with a hearing, knowing full well they have not complied with the requirements for a Special Use Variance as required by codes and rules of the Barrington Hills Village. Accordingly, it is the burden on the petitioner "to verify if the matter will be able to go forward on the day for the scheduled hearing."

Rule (7) (d) The public notice posting of this hearing posted at 789 Plum Tree Road does not list the relief requested and is set back into the flower bed on the petitioner's property such that it is partially concealed by vegetation and is not alongside the road or street frontage.

Therefore the basic requirements for the May 18th Zoning Board of Appeals hearing of "789 Plum Tree Road – Special Use Artificial Lake" have not been met and we the undersigned affirm this Hearing is unlawfully scheduled and should not be heard at the public hearing on May 18th or at any public hearing until all requirements of applicable Barrington Hills Village laws and rules are met.

Accordingly, we the undersigned petition the Barrington Hills Village Board and the Zoning Board of Appeals that we are opposed to the "789 Plum Tree Road – Special Use Artificial Lake"

Contingent Properties Owners:		
Name RANDY RAVEN	Address 17 W-SURREY LN.	Language 20-20-3
Isabel Kenal	7-Surcyland	Massell Kolnett
	J	/

Concerned Residents Of Barrington Hills:

Name	Address	Comments

the residents of Barrington Hills submit this petition to the Barrington Hills Village Board and to the Zoning Board of Appeals in the matter of the "789 Plum Tree Road – Special Use Artificial Lake" permit scheduled for Public Hearing on May 18, 2015:

Wherefore the Rules of Notice and Petition sets forth specifications and rules which the petitioner must comply with and rule (9) states that "No publication shall be made or hearing scheduled until the petitioner conforms to all of the rules..."

Wherefore the Following Rules, as enumerated below according to the specific rules that are violated, were not complied with:

Rule (1) The original and eight copies of the petition were not filed or submitted 30 days in advance of the hearing date. The date of the Notary letter on the petition is May 8th, 2015, only 10 days before the Public Hearing.

Rule (2) The original signed petition was not signed by the owners, Marian and Jasper Sanfilippo. The petition is signed by the architect, Mark A. Treiber, with an authorization letter from a neighbor to the property identified as Jeffrey Sanfilippo. Jeffrey Sanfilippo fails to identify his interest in the property or authorization to assign a third party to certify the Special Use petition.

Rule (3) The petition is not properly sworn as the assignment for Mark A Treiber was not made by the property owners.

Rule (5) Evidence is not provided in the petition requiring that "soil boring data, elevation and/or topographical surveys and engineering studies addressing existing and changed conditions for drainage, topography, vegetation, etc" has been complied with. In the letter dated May 14th 2015 from village engineer "Daniel Strahan specifically states his comments are general in nature because the final plans have not been submitted and the base flood elevation of the pond has not previously been studied.

Rule (6) b. The petition improperly identifies the owners of 20-20-377-005 as "Enval Liv Tr". The current owners of 20-20-377-005 were not properly identified or notified of this action.

Rule (6) e. Factual statements supporting this requested relief are insufficient or lacking all together as they fail to completely identify the waterways and tributaries that the artificial lake in question are fed by or drain into and will impact. The soil studies have not been conducted and final engineering plans have not been submitted.

Rule (7) (a) Petitioner has failed to serve all owners of contiguous or adjoining properties within 250 feet. And Petitioner has failed to "provide evidence of proper service of the notices at least/business days prior to the hearing by submitting the cancelled certified mail receipts and signed return cards or an affidavit of personal notice to adjacent property owners"

Rule (7)(b) "proper notice to state or federal agencies": All impact to Spring Creek and other affected tributaries should be noticed and evaluated by the appropriate federal and state agencies to assure other properties and waterways are not impacted. Petitioner has either failed to provide evidence of notice or failed to notify altogether state or federal agencies who would be concerned about the impact to Spring Creek and various tributaries of this special use variation.

Rule (7) (c) The petitioner has egregiously failed to comply with the requirements of their petition for a special use variance and has caused significant inconvenience to parties and witnesses by pushing forward with a hearing, knowing full well they have not complied with the requirements for a Special Use Variance as required by codes and rules of the Barrington Hills Village. Accordingly, it is the burden on the petitioner "to verify if the matter will be able to go forward on the day for the scheduled hearing."

Rule (7) (d) The public notice posting of this hearing posted at 789 Plum Tree Road does not list the relief requested and is set back into the flower bed on the petitioner's property such that it is partially concealed by vegetation and is not alongside the road or street frontage.

VILLAGE OF

Therefore the basic requirements for the May 18th Zoning Board of Appeals hearing of "789 Plum Tree Road – Special Use Artificial Lake" have not been met and we the undersigned affirm this Hearing is unlawfully scheduled and should not be heard at the public hearing on May 18th or at any public hearing until all requirements of applicable Barrington Hills Village laws and rules are met.

Accordingly, we the undersigned petition the Barrington Hills Village Board and the Zoning Board of Appeals that we are opposed to the "789 Plum Tree Road – Special Use Artificial Lake"

Contingent Properties Owners:

Name Drheny	Address Plyintnes	Comments
	dedress Plantnee dedress peace notice	20-20-374-654

Concerned Residents Of Barrington Hills:

Name	Address	Comments